NATIONAL FLOOD INSURANCE PROGRAM

Discovery Map

ONEIDA LAKE WATERSHED, NEW YORK

NEW YORK STATE OF OPPORTUNITY

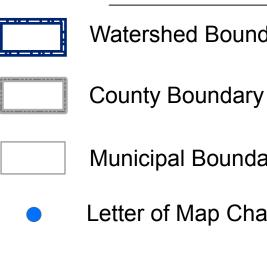
FEMA

Department of

Environmental

Conservation

Panel 1 of 2

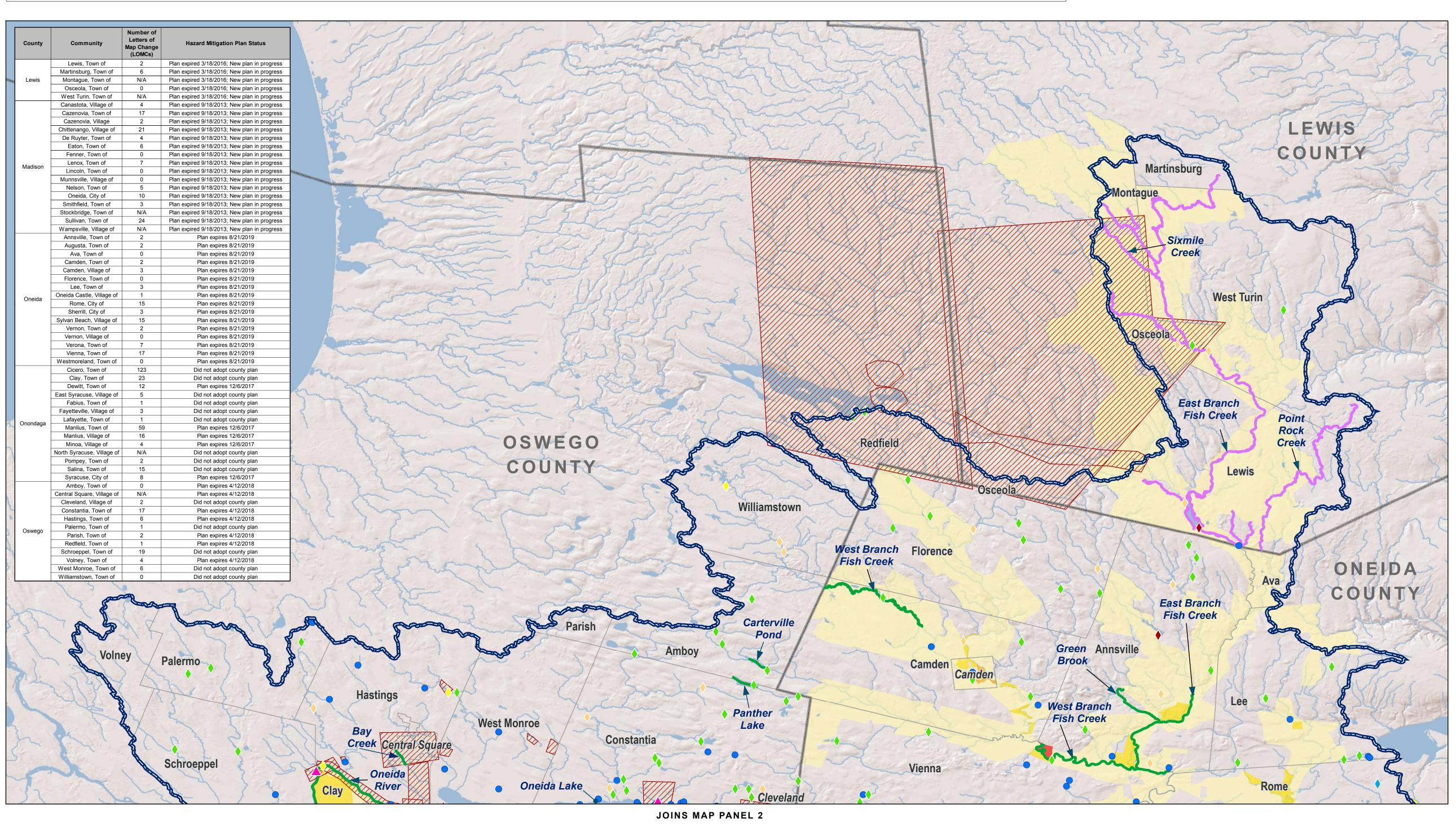


HAZUS Average Annualized Loss Dollar Amount



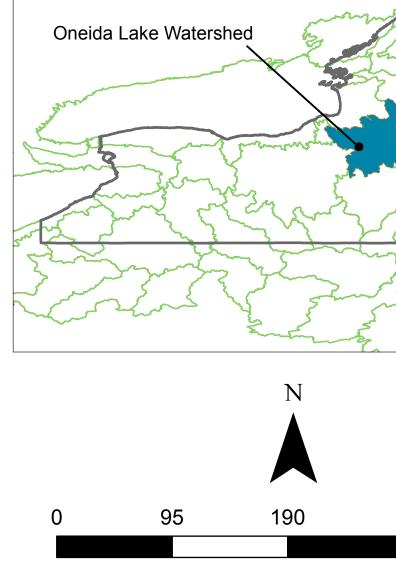
HUC-8 Code 04140202

RELEASE DATE September 2016

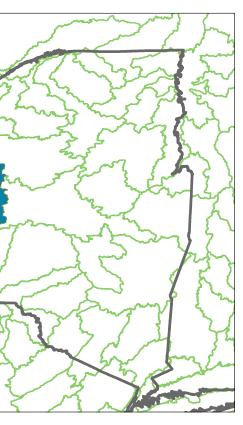


MAP SYMBOLOGY **Repetitive Loss** Watershed Boundary **Coordinated Needs Management** Strategy (CNMS) Mapping Need Approximate Stream **Municipal Boundary** Study Request **Detailed Stream** Letter of Map Change Study Request Dams Unclassified Class A Class B Class C

Class D



WATERSHED LOCATOR



380 Miles